

## Definitive Map of Rights of Way for Leicestershire Register of Definitive Map Modification Order Applications

Add a Byway open	to all tra	ffic alo	ng King	Stree	et Lar	ne.					
Application No.:	M1367 Legal Services Ref. No.: HTWMT/										
Application Status:	Byway open to all Traffic										
Geographical Locat	on										
Path No:		Route	name (i	f know	vn):						
Settlement:	Sproxto	Sproxton									
Parish:	Sproxton and Garthorpe										
District/Borough:	Melton	BC									
Nearest Town/City:	Melton	Melton Mowbray									
Start Location:	Stones	Stonesby Lodge, King Street Lane, Sproxton									
Start Grid Refs:	Landran	<u> </u>	6K831 2			<u> </u>	Northi	<u> </u>			23970
End Location:	Road le								prox	ton	
End Grid Refs:	Landran	Landranger: SK859 224 Eastings,Northings: 485930,					Northi	ngs:	485	930,3	22420
Applicant's Name, A The British Horse S Abbey Park, Staret	Society,			Z							
Applicant's Name, A The British Horse S	Society, on, Kenil			1	Dete	ermine	ed:*				
Applicant's Name, A The British Horse S Abbey Park, Stared Date Received: Application Stage(s) • Wildlife and Cour	Society, on, Kenil 02/0 : htryside A	worth ( 3/2022	CV8 2X2	Date				Certifie	ed? N	No	
Applicant's Name, A The British Horse S Abbey Park, Stared Date Received: Application Stage(s) • Wildlife and Cour • For Further Informa	Society, on, Kenil 02/0 htryside A tion	lworth ( 3/2022 ct 1981	<b>CV8 2XZ</b> Sch 14(	Date				Certific	ed? I	No	
Applicant's Name, A <b>The British Horse S</b> <b>Abbey Park, Stared</b> Date Received: Application Stage(s) • Wildlife and Cour • For Further Information Case Officer:	Society, on, Kenil 02/0 o: htryside Ad tion	worth ( 3/2022 ct 1981 n Senio	Sch 14(	Date 2) Not				Certifie	ed? I	No	
Applicant's Name, A <b>The British Horse</b> <b>Abbey Park, Staret</b> Date Received: Application Stage(s) • Wildlife and Cour • For Further Information Case Officer: Telephone:	Society, on, Kenil 02/0 or htryside Ad tion Elle 011	worth ( )3/2022 ct 1981 <u>n Senic</u> 6 305 7(	Sch 14(	Date 2) Not	tice S			Certific	ed? I	No	
Applicant's Name, A <b>The British Horse</b> <b>Abbey Park, Stared</b> Date Received: Application Stage(s) • Wildlife and Cour • For Further Information Case Officer: Telephone: Email:	Society, on, Kenil 02/0 or htryside Ad tion Elle 011	worth ( )3/2022 ct 1981 <u>n Senic</u> 6 305 7(	Sch 14(	Date 2) Not	tice S					No	
Applicant's Name, A <b>The British Horse</b> <b>Abbey Park, Stared</b> Date Received: Application Stage(s) • Wildlife and Cour • For Further Information Case Officer: Telephone: Email: Contents List:	Society, on, Kenil 02/0 or htryside Ad tion Elle 011	worth ( )3/2022 ct 1981 <u>n Senic</u> 6 305 7(	Sch 14(	Date 2) Not	tice S			Pa	ed? <b>I</b> age:	No	
Applicant's Name, A <b>The British Horse</b> <b>Abbey Park, Stared</b> Date Received: Application Stage(s) • Wildlife and Cour • For Further Information Case Officer: Telephone: Email: Contents List: <b>Application Form</b>	Society, con, Kenil 02/0 o: htryside A tion Elle 011 foot	worth ( 03/2022 ct 1981 <u>n Senic</u> 6 305 7( tpaths@	Sch 14( 0r 085 0leics.g	Date 2) Not	tice S			Pa		No	
Applicant's Name, A <b>The British Horse</b> <b>Abbey Park, Stared</b> Date Received: Application Stage(s) • Wildlife and Cour • For Further Information Case Officer: Telephone: Email:	Society, on, Kenil 02/0 or htryside A tion Elle 011 foot	worth ( 03/2022 ct 1981 <u>n Senic</u> 6 305 7( tpaths@	Sch 14( 0r 085 0leics.g	Date 2) Not	tice S			Pa		No	

\* Note the **Determination Date** is the occasion on which Leicestershire County Council formally decided whether or not to make an order in response to this application.

#### Form PT634

### **APPLICATION FOR DEFINITIVE MAP MODIFICATION ORDER**

#### WILDLIFE AND COUNTRYSIDE ACT 1981 DEFINITIVE MAP AND STATEMENT FOR THE COUNTY OF LEICESTERSHIRE

Please complete this form and return it together with Form PT636, and any evidence you wish to submit, to: Safe and Sustainable Travel Team, Environment and Transport Department, Leicestershire County Council, County Hall, Glenfield, Leicester, LE3 8RJ.

I/We. British Horse Society

of Abbey Park, Stareton, Kenilworth CV8 2XZ

hereby apply for an Order under Section 53(2) of the Wildlife and Countryside Act 1981, modifying the Definitive Map and Statement for the area by

\*adding a footpath/bridleway/restricted byway/byway open to all traffic

\*deleting a footpath/bridleway/restricted byway/byway open to all traffie

\*upgrading a footpath/bridleway/restricted byway

\*downgrading a bridleway/restricted byway/byway open to all traffie

\*v<del>arying the particulars in the Definitive Otatement relating to a footpath/bridleway/restricted</del>

(\*delete as appropriate)

Stonesby Lodge on the King Street Lane at approximate grid reference SK83192397 continues south east along the Lane crosses the Coston Road, Sproxton which runs from.....

.....

road from Buckminster Road to B676, Sproxton at approximate grid reference SK85932242

as shown on the attached plan.

I/We attach copies of the following documentary evidence (including statements of witnesses) in support of this application:

#### List of Documents

Tithe map 19 Leicestershire 039 Coston of 1844

William King's map of the tract of c	County Council in 1929 or shortly thereafter country surrounding Belvoir Castle, including extensive districts of the counties of Leicester hole of the county of Rutland published 1806
First edition Ordnance survey map OS One Inch sheet 143 –Bourn (O	s of the topographic series of England and Wales, surveyed 1784-1869 utline) published in 1899.
OS County Series Leicestershire X	(IV.9, Leicestershire XIV.13 and Leicestershire XIV.14 published 1885.
OS Six inch series Leicestershire 2 OS 25k series 43/82 published circ	
Bartholomew map of Great Britain	, Sheet 14 – Lincoln Fens published 1903
List of streets	
Signed	Dated02/03/2022

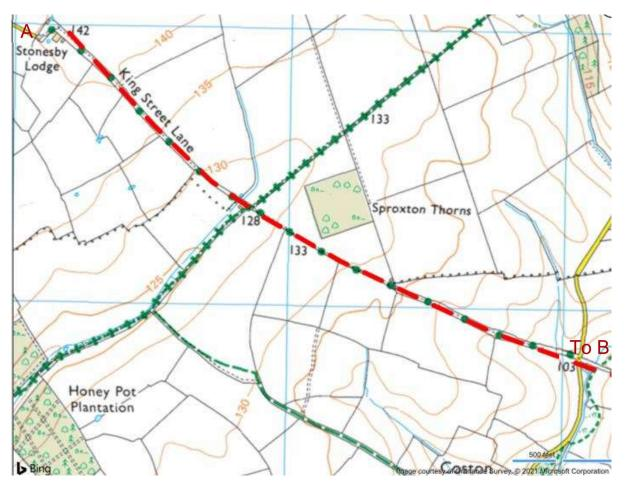
#### How we use your information

Any information you provide will be used in accordance with current data protection regulations and other relevant legislation. The information will be used to consider your application for a Definitive Map Modification Order. A copy of your application (including your name and address) will be published online in order to meet statutory requirements. Other personal details (such as telephone numbers, email addresses and signatures) will be removed before publication.

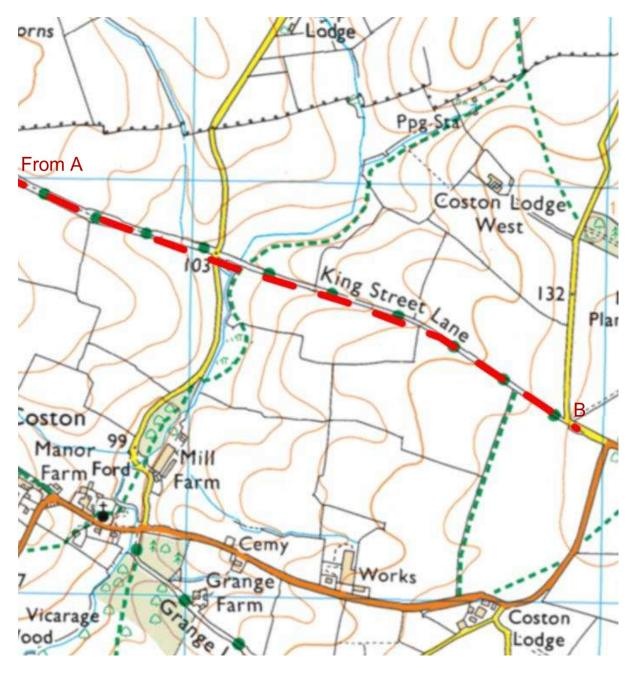
# **Definitive Map Modification Order Application**

Parish: Sproxton and Garthorpe Grid Reference: SK845230

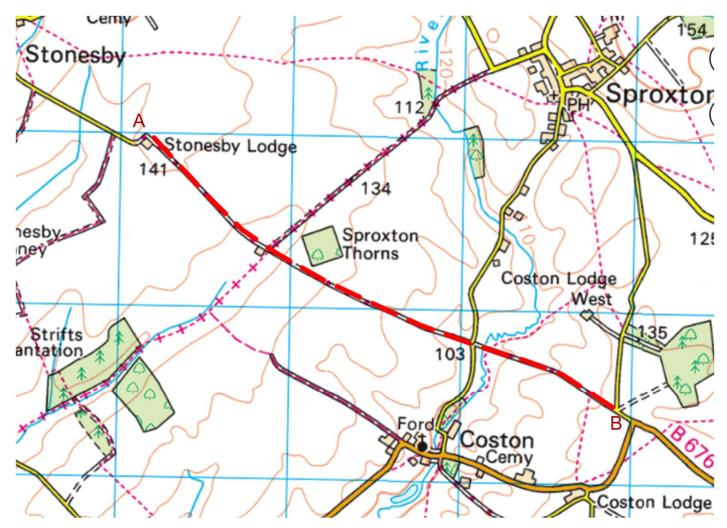
**Map of Path:** Route applied for is shown in RED DASHES starting at Stonesby Lodge on the King Street Lane continues south east along the Lane crosses the Coston Road, Sproxton to end at the road from Buckminster Road to B676, Sproxton. The route is shown as an ORPA on OS Maps and is not on the online Definitive Map. The application is for a BOAT



Map produced from extract of Ordnance Survey 1:25,000 scale mapping. When printed on A4 paper, the scale will be not less than 1:25,000 and thus meets the requirement of regulation 2 and regulation 8(2) of The Wildlife and Countryside (Definitive Maps and Statements) Regulations 1993.



Map produced from extract of Ordnance Survey 1:25,000 scale mapping. When printed on A4 paper, the scale will be not less than 1:25,000 and thus meets the requirement of regulation 2 and regulation 8(2) of The Wildlife and Countryside (Definitive Maps and Statements) Regulations 1993.



Map produced from extract of Ordnance Survey to show the whole of the application route from A to B on one map

### **Applicants Path Reference: LEI-0206**